MEMORANDUM

February 21, 2019

TO:

Planning, Housing, and Economic Development (PHED) Committee

FROM:

Pamela Dunn, Senior Legislative Analyst

SUBJECT:

Veirs Mill Corridor Master Plan

PURPOSE:

Worksession to development recommendations for Council consideration

Participants:

Casey Anderson, Chair, Montgomery County Planning Board Gwen Wright, Director, Montgomery Planning Department Mike Riley, Director, Montgomery Parks Carrie Sanders, Area 2 Chief, Montgomery Planning Department Jessica McVary, Planner Coordinator, Montgomery Planning Department Lisa Govoni, Housing Planner, Montgomery Planning Department

This is the Planning, Housing, and Economic Development (PHED) Committee's first worksession on the Veirs Mill Corridor Master Plan. A separate memorandum from Glenn Orlin addresses the transportation issues in the Plan. This memorandum will address all other Master Plan issues. Testimony relevant to the report is attached on ©1-34.

Councilmembers may wish to bring their copy of the Plan to the meeting.

BACKGROUND

The Veirs Mill Corridor Plan stretches approximately four miles between the Wheaton Central Business District (CBD) and the City of Rockville, encompassing several post-World War II neighborhoods. These neighborhoods are predominantly characterized by single-family homes supported by neighborhood schools, religious and civic institutions, parks and open space. The northern and southern limits of the Plan include the quarter mile around the future Bus Rapid Transit (BRT) stations identified in the 2013 Countywide Transit Corridors Functional Master Plan, properties adjacent to Veirs Mill Road, and several multi-unit residential properties along Twinbrook Parkway.

At the intersections of Veirs Mill Road with Connecticut Avenue and Randolph Road, the low-density residential neighborhoods transition to medium-density apartments and commercial establishments. A high-rise apartment building surrounded by garden-style units borders Veirs Mill Road near Rock Creek. At the intersection of Veirs Mill Road with Twinbrook Parkway and along Twinbrook Parkway towards the Twinbrook Metro, several more garden-style apartments punctuate the predominantly single-family neighborhoods.

Nearly 75 percent of the residents within the Plan area are African American, Asian, or Hispanic with Hispanic and Latino residents representing approximately 41 percent. The vision of the Master Plan is to preserve and strengthen the communities of the Veirs Mill corridor by enhancing existing community resources, increasing connectivity, and promoting safety in the public realm.

PLAN GOALS AND RECOMMENDATIONS

Land Use and Zoning

To support the Plan's vision, broad land use goals and recommendations are described on page 13 of the plan. With this as a guide, the following recommendations on land use and zoning are presented by district for specific properties. The Veirs Mill corridor has been split into four districts: Newport Mill, Connecticut/Randolph, Robindale, and Twinbrook.

Newport Mill District

The Newport Mill District begins at the eastern edge of the Plan area, at Galt Avenue and College View Drive extending to Valleywood Drive and Gail Street. The Newport Mill District is primarily characterized by single-family detached homes, although two townhouse communities are in the district: Town and Country and Montclair Manor. Maps 15, 16, and 17 on pages 76-78 show the existing zoning and the proposed zoning and land use for this district.

Town and Country Townhouses

Text in Master Plan: page 75 Map in Master Plan: page 76 Existing Zoning: RT-10 Proposed Zoning: TMD

Plan Recommendation: The Town and Country townhouse community is currently zoned Residential Townhouse (RT-10). The RT-10 zone was retained during the rewrite of the County Zoning Ordinance in 2014 with the specification that during any master planning process the zone would not be confirmed. Instead, a townhouse zone created during the rewrite process should replace the existing RT-10. The Plan recommends rezoning the Town and Country townhouses from RT-10 to the Townhouse Medium Density (TMD) zone. Staff supports the Master Plan recommendation for this property.

Montclair Manor Townhouses

Text in Master Plan: page 75 Map in Master Plan: page 76 Existing Zoning: RT-12.5 Proposed Zoning: TMD Plan Recommendation: The Montclair Manor townhouse community is currently zoned Residential Townhouse (RT-12.5). Like the RT-10 zone, the RT-12.5 zone was retained during the rewrite of the County Zoning Ordinance in 2014 with the specification that during any master planning process the zone would not be confirmed. The Plan recommends rezoning the Montclair Manor townhouses from RT-12.5 to the Townhouse Medium Density (TMD) zone. Staff supports the Master Plan recommendation for this property.

Connecticut/Randolph District

The Connecticut/Randolph District begins at Valleywood Drive, extending to the eastern edge of Matthew Henson State Park. The district includes a variety of housing types, including single-family, duplex, and multi-family units. In addition to the residential uses, the Connecticut/Randolph District is also the commercial center of the Veirs Mill corridor containing most of the commercial uses and employment establishments within the Plan area. Several community facilities and institutional uses are also located in this district, including Holiday Park Senior Center, Connecticut Belair Pool (private), the Department of Recreation Administrative Offices, and the Viers Mill Baptist Church.

Sites within the Connecticut/Randolph District that are recommended for rezoning include: the Stoneymill Square shopping center, the Veirs Mill Village shopping center, the northeast quadrant of Veirs Mill Road and Randolph Road, and the Department of Recreation Administrative Offices. Maps 18, 19 and 20 on pages 84-86 show the existing zoning and the proposed zoning and land use for this district.

Stoneymill Square Shopping Center

Text in Master Plan: page 79-80

Map in Master Plan: 84

Existing Zoning: CRT0.75 C0.75 R0.25 H45, and R-60

Proposed Zoning: CRT1.25 C0.75 R1.0 H75

Plan Recommendation: Stoneymill Square, located between Veirs Mill Road and Colie Drive, is approximately 13.6 acres in size and offers about 130,000 square feet of commercial uses. Nearly 13 acres of the site are owned by one entity with a long-term ground lease on a significant portion of the property. The site is currently zone CRT0.75 C0.75 R0.25 H45, and R-60. The site presents an ideal opportunity for new or infill development that could transform the auto-oriented center into a walkable, transit-oriented environment with improved neighborhood amenities. Recognizing the potential for Stoneymill Square to continue to provide neighborhood-serving uses and access to existing and future transit, the Plan includes long-term recommendations to guide the future redevelopment of this site. The Plan recommends rezoning the properties at the existing Stoneymill Square site from Residential-60 (R-60) and Commercial/Residential Town (CRT0.75 C0.75 R0.25 H45) to CRT1.25 C0.75 R1.0 H75 to encourage additional mixed-use development that includes housing. Staff supports the Master Plan recommendation for this property.

Veirs Mill Village

Text in Master Plan: page 81 Map in Master Plan: page 84

Existing Zoning: CRT0.75 C0.75 R0.25 H45, and R-60

Proposed Zoning: CRT1.25 C0.75 R1.0 H75

Plan Recommendation: Veirs Mill Village is approximately 3 acres in size and offers about 50,000 square feet of neighborhood-serving retail. The site is owned by one property owner and is currently zoned CRT0.75 C0.75 R0.25 H45 and R-60. Veirs Mill Village, although significantly smaller than Stoneymill Square, still provides an opportunity for redevelopment that could improve walkability, introduced limited housing, and provide community amenities such as a publicly accessible open space or plaza. Redevelopment could also improve the relationship between the site and the surrounding residential neighborhood. The Plan recommends rezoning the properties at the existing Veirs Mill Village site from Residential-60 (R-60) and Commercial/Residential Town (CRT0.75 C0.75 R0.25 H45) to CRT1.25 C0.75 R1.0 H75 to encourage mixed-use development that includes housing. Staff supports the Master Plan recommendation for this property.

Northeast Quadrant of Veirs Mill Road and Randolph Road

Text in Master Plan: page 82 Map in Master Plan: page 84

Existing Zoning: CRT0.75 C0.75 R0.25 H45 and CRN0.5 C0.5R0.25 H35

Proposed Zoning: CRT1.25 C0.75 R0.75 H65

Plan Recommendation: Five properties at the northeast quadrant of Veirs Mill Road and Randolph Road are approximately 5 acres in size, combined. These properties include a bank, a laundromat, a restaurant, and surface parking. The properties are zoned CRT0.75 C0.75 R0.25 H45. The property owner at 12125 Veirs Mill Road (the bank property) has stated an interest in pursuing a townhouse development on this 1.9-acre site. It is currently split-zoned CRT and CRN. The Plan recommends rezoning the properties at the northeast quadrant of Veirs Mill Road and Randolph Road (4100 and 12135 Veirs Mill Road, and the vacant properties) from Randolph Road, 12125 Commercial/Residential Town (CRT0.75 C0.75 R0.25 H45) and Commercial/Residential Neighborhood (CRN0.5 C0.5R0.25 H35) to CRT1.25 C0.75 R0.75 H65 to encourage mixed-use development that allows for consolidation of properties if desired. Staff supports the Master Plan recommendation for these properties.

Department of Recreation Administrative Office

Text in Master Plan: page 83 Map in Master Plan: page 84

Existing Zoning: R-60

Proposed Zoning: CRN1.0 C0.0 R1.0 H65

Plan Recommendation: Montgomery County owns two parcels adjacent to the commercial core of the Connecticut/Randolph District. The overall site is approximately 6 acres in size and is currently zoned R-60. The Montgomery County Department of Recreation Administrative Offices, a surface parking lot, and a small playground occupy the site. The Plan recommends rezoning the Department of Recreation Administrative Offices site from R-60 to CRN1.0 C0.0 R1.0 H65 to allow the construction of medium density residential development near the commercial center.

Testimony: The Council received testimony from Montgomery Housing Partnership (MHP) suggesting this County-owned property should be used to its maximum potential to provide affordable housing in this area. Other testimony, received from a resident living in this area, objected to the density and height recommendation for this site and suggested instead that the property be retained for use by MCPS.

Staff Recommendation: Rezoning to CRN with a residential density of 1.0 would allow approximately 110 townhouses, 200 multi-family units, or some combination to be built on this site. Design Guidance on page 83 of the Plan provides further direction for redevelopment, stating that more intense development should occur along major roads and higher density uses, traditional or stacked townhouses transition to the single-family neighborhood, and open spaces for public use be accessible to the existing residential properties as well as any new development. In addition, the County Zoning Ordinance contains compatibility requirements for development next to single-family neighborhoods that ensure height and setback compatibility. Rezoning this property would not prevent it from being used as a school site, should the County and MCPS be so inclined. Staff supports the Master Plan recommendation for this property.

Robindale District

The Robindale District begins at the eastern edge of the Matthew Henson State Park, extending to the Rock Creek crossing at Veirs Mill Road. It is characterized by parks, trails, institutional and civic uses such as the Kensington Volunteer Fire Department and St. Jude Catholic Church, as well as single-family and multi-family housing. Sites within the Robindale District that are recommended for rezoning include a handful of single-family properties at Robindale Drive, the Rock Creek Terrace Apartments, and parkland owned by the Maryland-National Capital Park and Planning Commission (M-NCPPC). Maps 21, 22 and 23 on pages 93-95 show the existing zoning and the proposed zoning and land use for this district.

Single-Family Properties at Robindale Drive

Text in Master Plan: page 96 Map in Master Plan: page 94

Existing Zoning: R-60

Proposed Zoning: CRN1.5 C0.0 R1.5 H45, and CRNF1.5 C0.0 R1.5 H45

Plan Recommendation: Redevelopment of the single-family residential properties across Veirs Mill Road from the Rock Creek Terrace Apartments provides an opportunity to consider alternative housing types that could improve the relationship between the scale of the high-rise apartments and the single-family community. In addition, the Plan recommends relocating the Bus Rapid Transit (BRT) station at Parkland Drive to Robindale Drive to take advantage of proximity to higher density land uses. The Plan recommends rezoning two single-family residential properties near Robindale Drive, 12607 and 12615 Veirs Mill Road, from R-60 to Commercial/Residential Neighborhood (CRN1.5 C0.0 R1.5 H45).

In addition, the Plan supports a future floating zone application for the Commercial/Residential Neighborhood Floating zone (CRNF1.5 C0.0 R1.5 H45) for three single-family residential properties to the east of 12607 Veirs Mill Road (12700 Robindale Drive, 4710 Adrian Street, and 4714 Adrian Street), for 12700 Weiss Street, and for the abutting outlot behind 12700 Weiss Street.

Testimony: The Council received testimony from the homeowners of both single-family properties on Veirs Mill Road recommended for rezoning. The brother and sister owners are in full support of the proposed rezoning.

Staff supports the Master Plan recommendations for these properties.

Rock Creek Terrace Apartments

Text in Master Plan: page 97 Map in Master Plan: page 94

Existing Zoning: R-H Proposed Zoning: R-10

Plan Recommendation: The Rock Creek Terrace Apartments, located at 12630 Veirs Mill Road, are zoned R-H. This zone was retained during the rewrite of the County Zoning Ordinance in 2014 with the specification that during any master planning process the zone would not be confirmed. The Plan recommends rezoning the Rock Creek Terrace Apartments from R-H to R-10, the closest applicable zone to the R-H zone. Staff supports the Master Plan recommendation for this property.

M-NCPPC Parkland

Text in Master Plan: page 97 Map in Master Plan: page 94

Existing Zoning: R-H Proposed Zoning: R-200

Plan Recommendation: Existing parkland owned by the M-NCPPC on Gaynor Road is currently zoned R-H. As stated above, the R-H zone was retained during the rewrite of the County Zoning Ordinance with the specification that, during any master planning process, the zone would not be confirmed. The Plan recommends rezoning the M-NCPPC property from R-H to Residential 200 (R-200), consistent with adjacent zoning for the Rock Creek Stream Valley Park. Staff supports the Master Plan recommendation for this property.

Twinbrook District

The Twinbrook District extends from the Rock Creek crossing on Veirs Mill Road to the western Plan boundary along Twinbrook Parkway. The district is primarily characterized by the Rock Creek Stream Valley Park and multiple garden-style apartments constructed within a park-like setting. The sites within the Twinbrook District that are recommended for rezoning include the following garden apartment complexes: Rock Creek Woods, Halpine View, Parkway Woods, and Halpine Hamlet. These developments provide a source of market-affordable rental housing to the community. Rock Creek Woods and Halpine View provide market-affordable rental housing to households earning less than 80 percent of the area median income. Parkway Woods and Halpine Hamlet, which are owned and operated by the Housing Opportunities Commission (HOC) and Montgomery Housing Partnership (MHP) respectively, provide subsidized rental housing within the District. The Twinbrook District is positioned near existing and future transit, including the Twinbrook Metrorail Station and a future BRT station on Veirs Mill Road. Due to this proximity and the age of these units, the apartments in this area are susceptible to redevelopment. Maps 24, 25, and 26 on pages 101-103 show the existing zoning and the proposed zoning and land use for this district.

Testimony (general): The Council received testimony from the County Executive regarding his concern with rezoning the four multi-family properties in the Twinbrook District, citing potential displacement of residents and loss of market-affordable housing. The Council also received testimony from the Sierra Club, advocating for even greater density at each of the Plan's six BRT stations while also praising the Plan's emphasis on preserving existing market-affordable housing.

Rock Creek Woods Apartments

Text in Master Plan: page 99 Map in Master Plan: page 102

Existing Zoning: R-20

Proposed Zoning: CRT1.25 C0.25 R1.25 H85

Plan Recommendation: The owners of the Rock Creek Woods Apartments have indicated that redevelopment of the property is highly likely due to the age of the buildings and challenges with the site's layout and utilities. The Plan recommends rezoning Rock Creek Woods from R-20 to CRT1.25 C0.25 R1.25 H85 to allow redevelopment of higher-density residential uses near the future BRT station.

Testimony: The Council received testimony from Bullis Tract LLC, owners of the Rock Creek Woods Apartments, supporting the Plan's recommended rezoning of its property. The owners emphasized the need to renovate their property due to aging and deteriorating utility infrastructure.

With the redevelopment of Rock Creek Woods, the Plan recommends maximizing residential development with a minimal amount of commercial density to fulfill the requirements of the Optional Method of Development of the CRT zone. The Plan also recommends that any optional method project including residential units provide a minimum of 15 percent MPDUs, and that providing two- and three-bedroom units be a priority for public benefit points.

Halpine View Apartments, Parkway Woods, and Halpine Hamlet

Text in Master Plan: page 100 Map in Master Plan: page 102

Existing Zoning: R-30

Proposed Zoning: CRT1.25 C0.25 R1.25 H85

Plan Recommendation: The Plan recommends rezoning the remaining properties in the Twinbrook District to a Commercial/Residential zone to facilitate higher density residential development near existing and future transit. Specifically, the Plan recommends rezoning the Halpine View Apartments, Parkway Woods, and Halpine Hamlet from R-30 to CRT1.25 C0.25 R1.25 H85.

For Halpine View¹, like Rock Creek Woods, the Plan recommends maximizing residential development with a minimal amount of commercial density to fulfill the requirements of the Optional Method of Development of the CRT zone. The Plan also recommends that any optional method project including residential units provide a minimum of 15 percent MPDUs and provide five percent market-affordable units pursuant to a rental agreement with the Department of Housing and Community Affairs (DHCA)

¹ The Plan appears to include Parkway Woods and Halpine Hamlet in the more specific recommendations for Halpine View; however, there is also property-specific reference to Halpine View that contradicts this intent. Staff believes the recommendations related to affordable housing only apply to Halpine View. The text should be clarified.

for 20 years. Redevelopment must be phased to ensure maintenance and/or creation of a minimum of five percent market-affordable units. The Plan also requires that, under redevelopment, a range in unit sizes must be provided; at a minimum, 17.5 percent of all new units must be two- and three- bedroom units, which includes replacement of the 307 two- and three- bedroom units existing today.

In addition, the Plan covers recent actions regarding Aspen Hill Road Extended. Consistent with previous master plans, the Veirs Mill Corridor Master Plan supports the abandonment of Aspen Hill Road Extended, recommending that the County return the land to the property owner. Testimony received from the property owner's representative clarifies that the parcel was conveyed by a deed in fee simple (at no cost). As such, the Aspen Hill Road Extended parcel can only be disposed of through the County's disposition process. The County and Halpine View have not been able to agree on a fair value for the return of the parcel (even though it was originally conveyed at no cost). The property owner has requested that the parcel be returned in exchange for the requirement that Halpine View provide 30 percent of the dwelling units attributable to the density of the 1.9-acre parcel in the form of MPDUs.

Testimony: The Council received testimony regarding Halpine View Apartments from Bob Dalrymple, the property owner's representative. This testimony supports the Plan's proposed rezoning for Halpine View, as well as all the affordable housing and unit type recommendations. The testimony also supports numerous design recommendations for the site and advocates for the return of Aspen Hill Extended in exchange for increased MPDUs.

With respect to Parkway Woods and Halpine Hamlet, representatives from HOC and MHP (the owners and operators of these properties, respectively) informed Planning Staff that both properties were recently renovated under a tax credit program that prevents redevelopment of these properties for 10-15 years.

Testimony: The Council received testimony from Montgomery Housing Partnership (MHP), the developer of Halpine Hamlet Apartments, supporting the Plan's recommended rezoning of its property. MHP recognizes the potential for redevelopment to increase rental rates in the area – suggesting that the best way to address the loss in market-affordable units is for the County to aggressively seek to identify County-owned sites where affordable housing can be located.

Staff Recommendation: There are six multi-family apartment complexes in the Veirs Mill Corridor Master Plan area. Two are not recommended for rezoning (Village Square – Wheaton and Rock Creek Terrace). Two have recently been renovated under a tax credit program, making them ineligible for redevelopment for the next 10-15 years (Parkway Woods and Halpine Hamlet). Two complexes have requested rezoning to facilitate redevelopment due to the age of the units and infrastructure (Rock Creek Woods and Halpine View). Rock Creek Woods and Halpine View currently provide market-affordable housing to the community; however, none of the units are income restricted.

The Council has faced the issue of rezoning market-affordable housing in other recent master plans, such as Lyttonsville and White Flint 2. The primary concerns with rezoning are the loss in market-affordable units, the potential displacement of current residents, and the loss of 2- and 3- bedroom units prevalent in older garden-style structures. However, these developments, given their age, face several challenges such as systemic problems with water and sewer infrastructure and mechanical systems nearing the end of their useful life. Rock Creek Woods and Halpine View, both built more than 50 years ago, have testified to these problems.

One option would be to retain the current zoning on these properties. This would ensure no displacement of residents in the near term and no loss in two- or three- bedroom units; however, as systemic infrastructure and utility issues worsen over time, property owners will most likely be required to upgrade and renovate existing buildings, even without an increase in density. This may necessitate vacating buildings. Once upgraded, there is no guarantee these units would remain affordable to families at or below 80 percent of the area median income (AMI). Additionally, there are no MPDUs in Rock Creek Woods or Halpine View, and renovation without a change in density would not require them. Retaining the current zoning doesn't necessarily result in no change to the affordability or tenure of residents in these units over the life of the Plan.

A second option would be to rezone these properties in conjunction with requirements to provide MPDUs, retain market-affordable rents through an agreement with the DHCA, and incentivize no loss in the number of two- and three- bedroom units. This is primarily what the Plan proposes, as described above.

A third option would be to split-zone these properties. This option would allow for the requirements associated with affordable housing to be implemented on the rezoned portion of the site during the redevelopment process. The portion of the site not rezoned would receive no increase in density; as such, any renovation or rehabilitation would not require MPDUs, retention of residents, or market-affordable rents. During the Planning Board worksessions on this Plan and during worksessions on the Lyttonsville Plan, the idea of split zoning was raised. In both Veirs Mill and Lyttonsville, it was decided (either by the Board or the Council) that the entire site should be rezoned. This would provide the property owner flexibility to redevelop all or part of the site, using the total density of the site to offset the cost of providing additional MPDUs, restricting rents on some units to a level affordable to residents earning less than 80 percent of AMI, and retaining/constructing the same number of two- and three-bedroom units available today.

Staff supports the second option with modifications. Staff supports the Plan recommendation for Rock Creek Woods to be rezoned from R-20 to CRT1.25 C0.25 R1.25 H85. Staff also supports the recommendation that any optional method project including residential units provide a minimum of 15 percent MPDUs, and that providing two- and three- bedroom units be a priority for public benefit points. Given a primary land use goal of the Plan is to preserve and enhance market-affordable housing, Staff recommends that with redevelopment five percent of the units be provided at market-affordable rents pursuant to a rental agreement with the Department of Housing and Community Affairs (DHCA) for 20 years.

Staff supports the Plan recommendation for Halpine View, Parkway Woods, and Halpine Hamlet to be rezoned from R-30 to CRT1.25 C0.25 R1.25 H85. Staff also supports the recommendation that any optional method project including residential units provide a minimum of 15 percent MPDUs.

Staff recommends the following modifications to the other recommendations for Halpine View. According to Co-Star data, for all new multi-unit developments in Montgomery County built from 2014-2018, the unit mix was 9% studios, 53% one-bedroom, 35% two-bedroom, and 4% three-bedroom. However, not all developments offer three-bedroom units: for new multi-unit developments in complexes that provided three-bedroom units, the mix was: 7% studios, 52% one-bedroom, 32% two-bedroom, and 9% three-bedroom. Requiring redevelopment of Halpine View to provide a minimum of 17.5 percent of all new units as two- and three-bedroom units is below what the market is currently providing. Today, 54% of the units in Halpine View are two- and three- bedroom units (44% two-bedroom, 10% three-bedroom). Staff recommends that with redevelopment a minimum of 20 percent of

the units be provided as two-bedroom units, and five percent of the units be provided as three-bedroom units. This goes far above the current number of these types of units available today while remaining conservatively below what the market is providing, on average.

In addition, given the increase in units available under the new zone for Halpine View, Staff recommends 10 percent of the units be provided at market-affordable rents for 20 years and that redevelopment be phased to minimize the displacement of residents and ensure maintenance and/or creation of a minimum of 10 percent market-affordable units. Language should also be added to the Plan that would ensure priority be given to existing residents for the units under rental agreement and the 2-and 3- bedroom units.

Parks, Trails and Open Space Goals and Recommendations (pages 59, 88, 98, 104)

The 2017 Park, Recreation and Open Space (PROS) Plan, developed by the Department of Parks, serves as the planning policy for parks and recreation in Montgomery County. The PROS Plan suggests that each master plan include an open space system that addresses specific needs, including active recreation destinations; a central "civic green" urban park; an interconnected system of sidewalks and trails to connect parks and open spaces; and wooded areas to provide a sense of contact with nature.

The parks located within and near the Veirs Mill Corridor Master Plan area fulfill the need for active recreation destinations. The Plan area also includes prominent trails that enhance connectivity between parks and open spaces. The Rock Creek Stream Valley Park and the Matthew Henson State Park also offer wooded areas to put visitors in contact with nature. While the existing park, open space and trail network addresses many of the needs within the Plan area, the community noted that the Veirs Mill Plan area lacks a central "civic green" or open space for public gathering and community events.

Plan Recommendations: The Plan offers one corridor-wide recommendation related to parks, trails and open space to improve the visual presence of existing and future community destinations, such as parks, trails, open space and community facilities within and adjacent to the Plan area through enhanced connections and wayfinding. Staff supports this recommendation.

The Plan also makes property-specific recommendations with respect to parks, trails and open space, providing details regarding the types of elements to include in each facility/location.

For Stoneymill Square, Veirs Mill Village, and the Department of Recreation Administrative Office site, the Plan recommends creation of a public open space, similar to a neighborhood green urban park (as defined in the PROS Plan), when the property redevelops. For Stoneymill Square, the public open space should be at least one acre in size. For Veirs Mill Village the public open space should be at least a quarter-acre in size, and for the Department of Recreation Administrative Offices site the public open space should be at least half-acre in size.

In the Robindale District, the Plan recommends Parklawn Local Park be redesigned when Bus Rapid Transit and/or improved pedestrian and bicycle facilities are constructed. In the Twinbrook District, the Plan recommends that with the redevelopment of Rock Creek Woods, a public open space totaling a minimum of 1.2 acres in size (to be divided between the two properties) be provided when the complex redevelops. With the redevelopment of Halpine View, Parkway Woods, and Halpine Hamlet the Plan recommends a paved trail connection to the new Twinbrook Trail connector to the Rock Creek Trail and

public open space totaling a minimum of 4.5 acres in size (including at least three open spaces a minimum half-acre in size) be provided.

Staff supports the property-specific recommendations for parks, trails and open spaces; however, the combined recommendation for Halpine View, Parkway Woods, and Halpine Hamlet should be separated into property-specific recommendations. While the Plan envisions these properties redeveloping in a coordinated fashion, that may not occur. Staff suggests that with the redevelopment of Halpine View, a paved trail connection to the new Twinbrook Trail connector to the Rock Creek Trail and public open space totaling a minimum of 3.75 acres in size (including at least three open spaces a minimum half-acre in size) be provided. With the redevelopment of Parkway Woods, public open space totaling a minimum of a quarter-acre in size should be provided, and with the redevelopment of Halpine Hamlet, public open space totaling a minimum of a half-acre in size should be provided.

Environmental Goals and Recommendations (pages 60-61)

The Veirs Mill Corridor Master Plan is in the Rock Creek watershed and crosses five sub-watersheds: Veirs Mill Mainstream, Turkey Branch, Kengar, Joseph's Branch, and Kensington Branch. Most of the development in the corridor occurred before stormwater management regulations were established. The long-term goal of transforming Veirs Mill Road into a multimodal complete street with bus rapid transit offers opportunities to add green infrastructure such as street trees and stormwater management.

The Plan sets environmental goals that provide a basis for the Plan's recommendations. These goals include increasing tree canopy cover and diversity of tree species; improving water quality through stormwater management retrofits and impervious surface reduction; reducing energy consumption/increasing air quality; and protecting and improving natural resources. To achieve these goals, the Plan makes several recommendations.

Plan Recommendations: To increase tree-canopy cover, the Plan recommends incorporating street trees along Veirs Mill Road, using advanced planting techniques to increase the soil area for tree roots, and establishing a minimum 30 percent tree canopy cover for new or retrofitted surface parking areas.

Staff supports these recommendations with one modification. The Zoning Ordinance currently requires that each parking lot maintain a minimum tree canopy of 25 percent coverage. While a 5 percent increase in coverage may seem like a small increase, it is unclear whether this, in combination with significant stormwater management retrofits, would be feasible on every site. Staff recommends adding "where feasible" to this requirement and allow for a case-by-case evaluation at the time of redevelopment.

To minimize and mitigate stormwater run-off from paved, impervious surfaces, the Plan recommends encouraging compact development, reducing sediment load from existing development through stormwater management retrofits, and incorporating site-specific innovative stormwater management practices into the development of the BRT lanes and stations. These actions are all likely to occur through the development or redevelopment process and provide reasonable flexibility in their implementation. **Staff supports these recommendations.** The Plan also recommends retrofitting unused rights-of-way and private institutional and commercial properties with easements to provide stormwater retention facilities. Staff is not really sure how this recommendation would be implemented. The Committee may want to ask Planning Staff how they see this recommendation achieved.

To reduce energy consumption and increase air quality, the Plan recommends prioritizing safe pedestrian connections to existing and proposed transit, locating existing and proposed transit stops to provide safe access to communities on both sides of Veirs Mill Road, and working with private institutional and commercial property owners to promote shared parking facilities. **Staff supports these recommendations.**

Testimony: The Council received testimony from the Rock Creek Palisades Citizens Association advocating for improved air quality, greater stormwater management, and maintenance of tree cover in the Plan area. Wheaton Hills Civic Association also provided testimony to support improved stormwater management and protection of Joseph's Run (the stream that flows into Wheaton-Claridge Park).

To protect and improve natural resources, the Plan recommends avoiding stream crossings and other impacts to natural resources as much as possible when altering or adding to the transportation network; enhancing and expanding existing natural areas with forest and tree plantings required by new development; and minimizing grading to preserve areas of steep slopes and highly erodible soils. **Staff supports these recommendations.**

Community Facilities Recommendations (pages 62-67)

Plan Recommendations: The residents of the Veirs Mill Corridor Plan area are well-served by community facilities, including parks, trails, community centers, libraries and schools. The Plan does not recommend any new facilities but recommends improved connectivity between transit and existing facilities to strengthen, enhance, and promote these facilities and their services. The Plan also recommends improving the gateway to the Holiday Park Senior Center from Veirs Mill Road to enhance its visibility, integrating evening programming for youth should the facility modernization plans, as recommended in the Recreation Facility Development Plan, be undertaken. Staff supports these recommendations.

The Veirs Mill Corridor Master Plan area includes parts of the Downcounty Consortium of schools and three other MCPS high school clusters, Richard Montgomery, Rockville, and Walter Johnson. Tables 6 and 7 on page 65 of the Plan list all the schools in the Plan area and the projected enrollment impact of the Plan. Full build out of the Plan's development potential is estimated to result in approximately 286 elementary students, 116 middle school students, and 162 high school students. It is estimated that build out of the Plan, requiring redevelopment of several properties, will take 20-30 years. During this timeframe school enrollment and student generation rates will fluctuate, making it impossible to precisely gauge the impact on schools. Nevertheless, the Planning Department will evaluate development applications for school adequacy against the available capacity identified through the Adequate Public Facilities annual school test.

Should the need arise to accommodate additional students as a result of this plan, MCPS would determine if space is available at nearby schools within the cluster or in adjacent clusters; if not, an addition or additions would be considered. If capacity of existing schools (with additions) is insufficient, then opening a new school would be evaluated. A new school could be provided either by reopening a former school site, or as a newly-constructed facility. The Plan provides a detailed list of numerous former school sites within and near the Plan area. In addition, it is noted that MCPS is currently planning for a significant addition to Northwood High School and is planning for the reopening of Woodward High School. Both facilities will provide high school capacity to the Plan area. The Plan's recommendation with respect to school facilities is to ensure options for providing adequate student

enrollment capacity within the Richard Montgomery Cluster and the Downcounty Consortium, particularly at the high school level. Staff supports this recommendation.

Good evening. Greg Ossont testifying on behalf of County Executive Elrich.

The County Executive is pleased to see that the Veirs Mill Corridor Master Plan recognizes the diversity of the master plan area, with its majority-minority demographic and a varying range of income levels. He also applied the Plan's strong support of Bus Rapid Transit (BRT).

The Executive wants to focus on two major elements of the Plan: one is the importance of pedestrian, cycling, and auto safety along the corridor; the other is maintaining affordable rental housing opportunities for the hundreds of residents of the area below the 60% AMI range.

He has two major concerns: one is the very significant costs of the public safety projects recommended in the plan; the other is the likely displacement of current residents and a net loss of affordable housing for a population already burdened by rental housing costs.

The 15 pedestrian incidents since 2015 that seriously injured 9 people and resulted in 6 fatalities is simply unacceptable, and the Executive wants to take steps to address this horrific situation. Given the county's fiscal constraints, the Executive asks that you separately identify and prioritize short-term safety improvements so that we can begin to budget for the most critically needed near-term solutions.

As many of you already know, the County Executive has made clear that fundamental to any successful strategy to increase affordable housing is preservation of market-rate affordable housing. He has tasked DHCA with developing innovative options for creating and maintaining housing affordability and family-sized apartments without assuming that older garden style apartments or other naturally occurring affordable housing must be torn down and redeveloped.

That is why he is concerned about the Plan's recommendation to rezone the four multifamily properties in the Twinbrook District. These currently provide almost 1,000 rental units, including many 2- and 3-bedroom apartments with rents that range from a low of \$746 for a studio apartment to a high of \$1,985 for a 4-bedroom unit. And according to data provided by CountyStat (see attached document), about 45% of the residents in this area are below the 200% of the federal government's poverty level, (which is \$51,500 for a family of four) and about half of the residents are rent-burdened.¹ Viewed through a racial equity lens, this plan threatens to reduce available affordable housing in an area where approximately 80% of the population is nonwhite.

These concerns have raised questions for the County Executive: If you rezone these properties, how many units will the redeveloped sites provide? What is the net loss in the number of units that now serve this population? How many residents will be displaced and never come back? For the Twinbrook district, the Plan calls for 15% MDPUs, 5% "market-rate affordable" units (which disappear after 20 years), and "a minimum 17.5% of two- and three-bedroom units" – there is not enough information here to really understand what the end results will be, although it will most

¹ Rent burdened is defined as paying more than 30% of household income for rent.

² Page 100 of the Planning Board Draft of the Veirs Mill Corridor Master Plan

certainly mean fewer truly affordable units appropriate for families. Concern about the "missing middle" in the housing market must not over-ride the need for maintaining and expanding housing for the working poor. The plan as currently presented threatens to reduce the existing stock of available family-size apartments. Not only, is there is no requirement to replace the existing number of 2-, 3- and 4-bedroom units, there is no requirement to expand beyond what exists now. In other words, this plan threatens to increase the affordable housing crisis. The Executive urges you to address the growing affordability gap by preserving the existing unit mix and rents and increasing the supply for the most vulnerable in the rental housing market.

Briefly, on other subjects, the Plan recognizes that opportunities for environmental enhancements are not limited to redevelopment or expensive transportation related capital improvements. The Executive encourages strong language that supports environmental enhancements to existing neighborhoods and the County's parks and open spaces as a means of reducing flooding in the Turkey Branch area and improving the quality of life for the Veirs Mill Corridor communities.

Finally, the Executive asks for more time to weigh in on the proposed rezoning of the two countyowned sites near the commercial core of the Connecticut/Randolph District (currently occupied by the Department of Recreation administrative offices, a surface parking lot, and a small playground).

Thank you for the opportunity to speak. The Executive branch looks forward to participating in the upcoming work sessions.






HEALTH WAR AND THE STREET OF T

Data-Informed Community Building Rental Housing Deep-Dive





Montgomery County is the most populous county in Maryland and is home to 1,058,810 residents. Most of these residents live in unincorporated areas within the County.

Montgomery County has grown an estimated 89% since 2010



Montgomery County is one of the most prosperous counties in the US with a median household income of \$103.128.

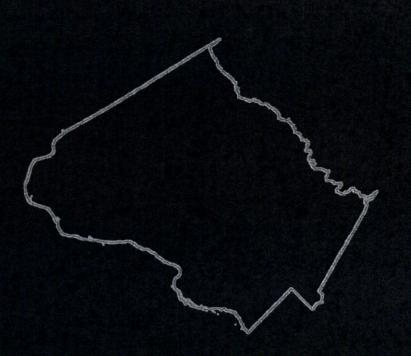
The Median Home Value is \$467,500

#17 highest median household income among all US counties

EDUCATION

Montgomery County is one of most educated counties in United States. 58.3% of Resident have attained a Bachelors degree and 31.6% have attained a post graduate degree.

#7 highest in percent attaining postgraduate degree among US counties



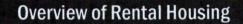
Montgomery County, Maryland

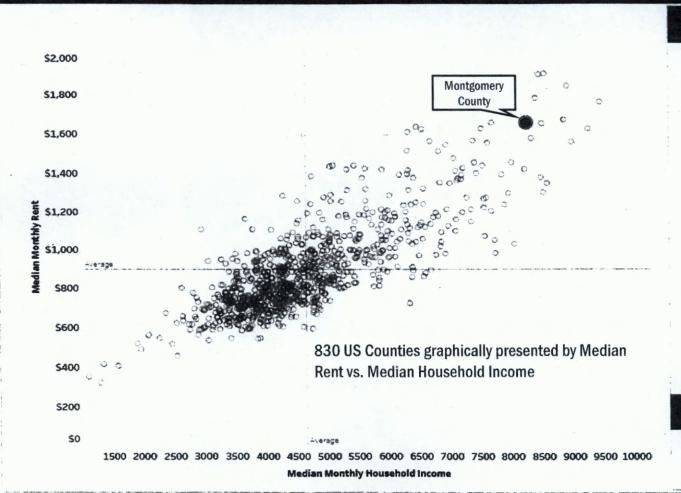




Rental Housing Market







Summary Data

Estimated Renter Occupied Units 126K or 34.4%

Renter Housing Burdened 51.1%

75% of Units Reside in: Silver Spring, Rockville, Gaithersburg, & Bethesda

Average 2 Bedroom Rent: \$1,714/month

Source

Source: Census Bureau ACS 5yr estimates DP04 2016 Montgomery County Rental Survey 2018


2



Demographics of the County



Census Block Groups that are Majority Non-White Hispanic



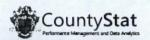
Overview

A Diverse County
304 of the County's 614 Census
Block Groups are Minority
Majority


Renters are Diverse
An estimated 70% of the
County's renters live within these
Minority Majority Census Tracts



Demographics of the County (cont.)



Census Block Groups by the Plurality Race



Overview

Disparities Across Ownership

Black or African American

37.2k of the 65k Black or African American-Headed
Households are Renters (57%)

Hispanic or Latino
25.3k of the 49.7k Hispanic or Latino-Headed
Households are Renters (51%)

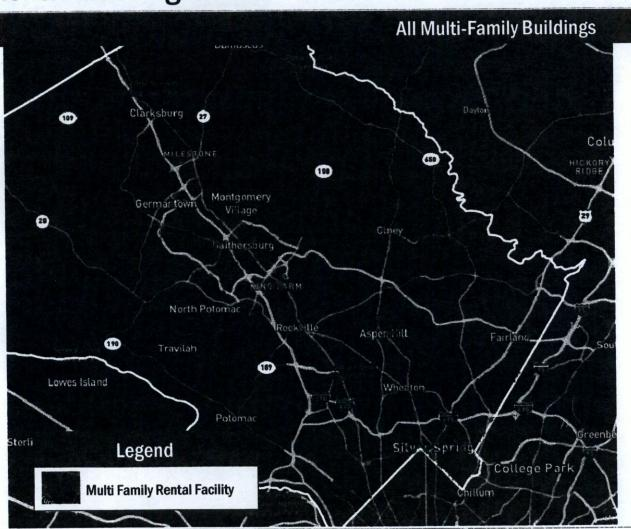
White Alone

48.3k of the 196.2k White Alone-Headed Households are Renters (25%)



Rental Housing Market





Overview

- 80-90K rental units are licensed by DHCA each year as licensed multi-family facilities.
- Another 30-40K+ units reside in private condominium/townhouse/single-family rentals and "grey-market" rentals that go unlicensed.
- Municipal Multi-Family Facility data that is not administrated by DHCA may be less accurate than rental facility data in our purview.

Notes/Source

Source: Montgomery Planning Department



Deep Dive into High Density Renter Communities (HDRC)



Deep-Dive Analysis



Purpose


Purpose: The purpose of this analysis is to take a deep-dive look into high-density rental communities (HDRCs) in the County to identify community characteristics and possible objective indicators of distress. The following analysis will use multiple datasets to provide a holistic view into the demographics, fiscal, and physical characteristics of specific rental communities.

1

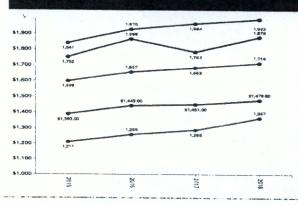
Deep-Dive Analysis

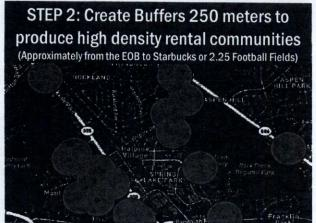


Methodology




STEP 4: Join in Rental Survey Information and Code Enforcement data

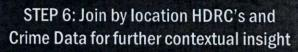




STEP 5: Join by location HDRC's and census blockgroup Information for contextual demographic information












Deep-Dive Analysis



Output



Overview

- The steps on the previous slide provide us with an objective way of defining HDRCs
- The product of these steps generate 45 communities ranging from 400-13,131 in Downtown Silver Spring.
- Median Units= 969 Units



Notes/Source

Source: MCG Department of Housing and Community Affairs **Note**: Please find the 3 manual alterations in the Appendix, Municipalities TP, Rockville, Gaithersburg may have less accurate than rental facilities administrated by DHCA.

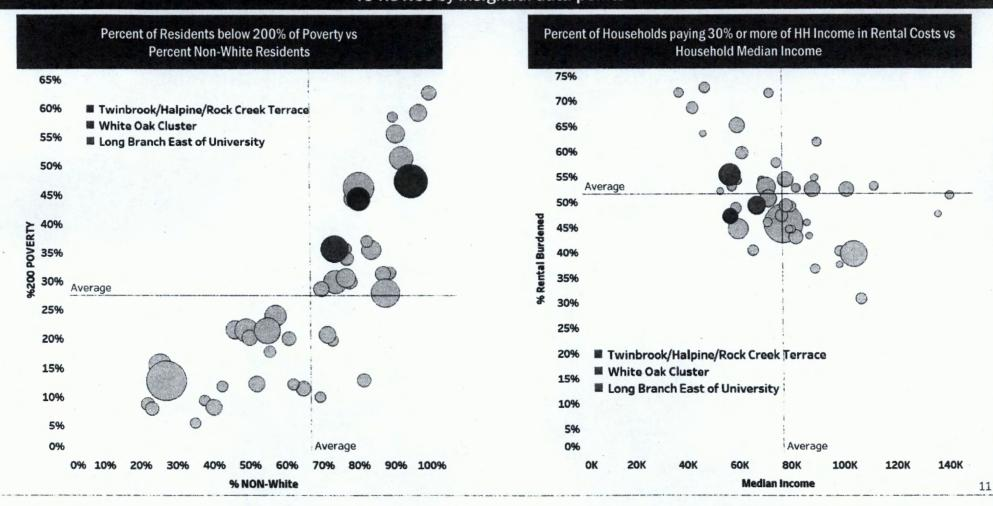
10



Deep-Dive Analysis



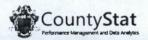
45 HDRCs by insightful data points



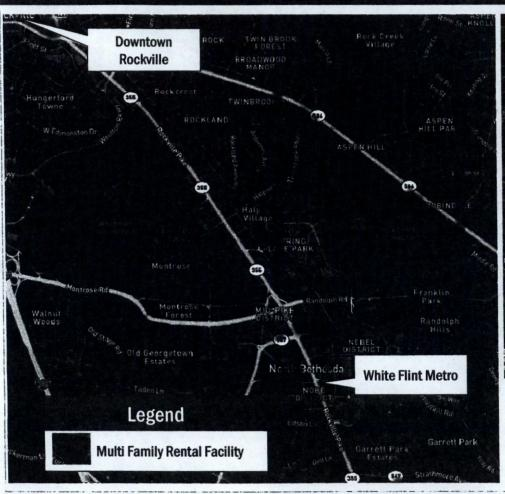


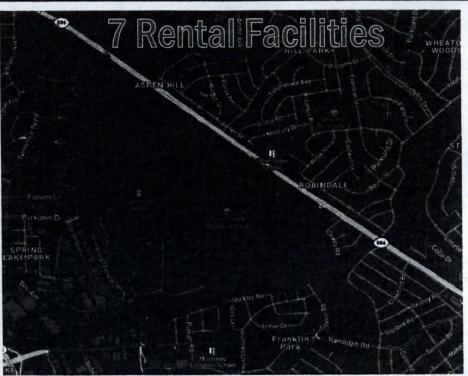






Twinbrook/Halpine/Rock Creek Terrace





Cluster: Twinbrook/Halpine/Rock Creek Terrace

Facilities: 7

1 Bedroom Avg Rent: \$1,255

Units: 2,130 (304.3 unit avg)

2 Bedroom Avg Rent: \$1,430


Violations per 100 Units (FY17&FY18): 12.4

13





Twinbrook/Halpine/Rock Creek Terrace: Demographics



Note: All demographic information is presented as a representation of the HDRC's surrounding community. Demographic information and crime data are aggregated figures of each HDRC's corresponding census block groups (shown in blue above).

Cluster: Twinbrook/Halpine/Rock Creek Terrace

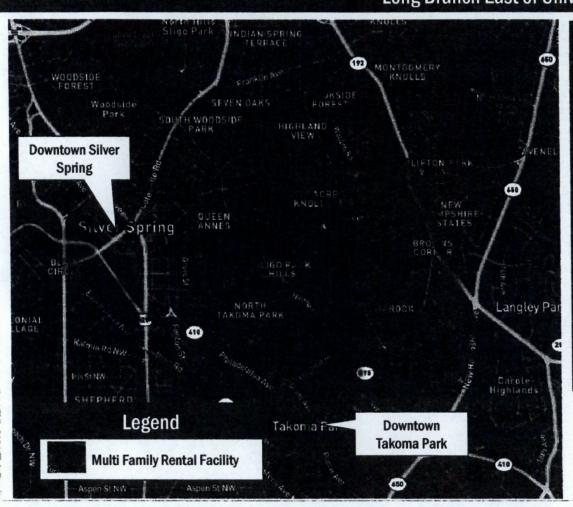
Variable	Value	Rank among 45 HDRCs
%Rental Burdened Households	47%	31
Median Income	\$57,230	39
% At or Below 100% of Poverty	16%	11
% At or Below 200% of Poverty	44%	9
% Black	24%	21
% Hispanic	33%	13
% Non-White	80%	15
%Foreign Born*	53%*	
% LEP HH	19%	8
Crime per Capita 10K	291	29


^{*} Census Tract level aggregation





Long Branch East of University





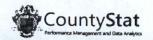
Cluster: Long Branch East of University

Facilities: 118 Units: 2,828 (23.9 unit avg) 1 Bedroom Avg Rent: \$1,069 2 Bedroom Avg Rent: \$1,314

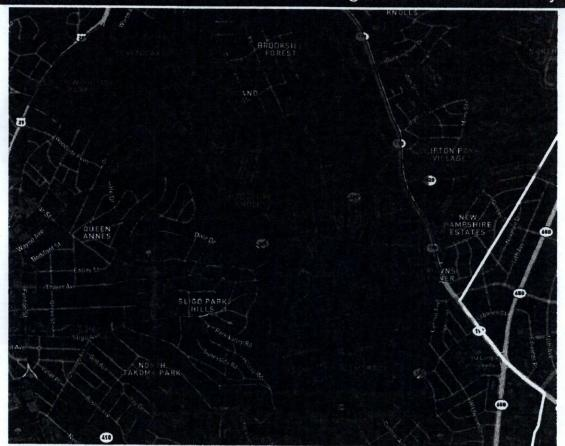
Violations per 100 Units (FY17&FY18): 95.5

15





Long Branch East of University: Demographics



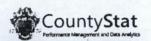
Note: All demographic information is presented as a representation of the HDRC's surrounding community. Demographic information and crime data are aggregated figures of each HDRC's corresponding census block groups (shown in blue above).

Cluster: Long Branch East of University

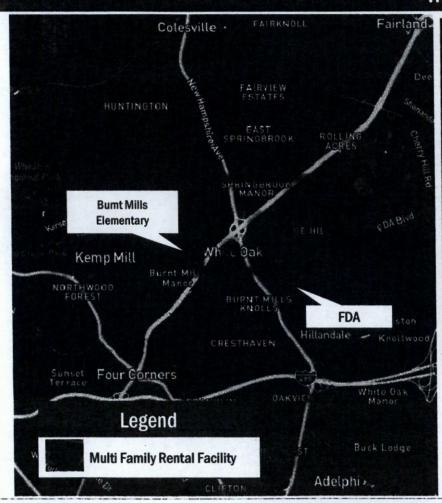
Variable	Value	Rank among 45 HDRCs
%Rental Burdened Households	49%	25
Median Income	\$67,337**	30
% At or Below 100% of Poverty	15%	14
% At or Below 200% of Poverty	36%	12
% Black	25%	19
% Hispanic	40%	8
% Non-White	74%	22
%Foreign Born	38%*	
% LEP HH	17%	11
Crime per Capita 10K	393	23

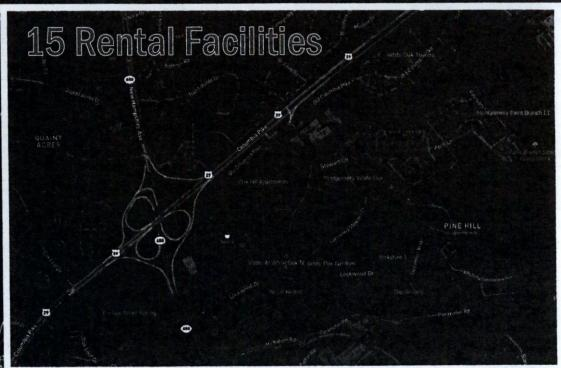
^{*} Census Tract level aggregation ** weighted average of 10/11 block groups 16





White Oak Cluster





Cluster: White Oak

Facilities: 15

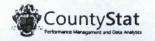
Units: 4,239 (283 unit avg)

Violations per 100 Units (FY17&FY18): 55.4

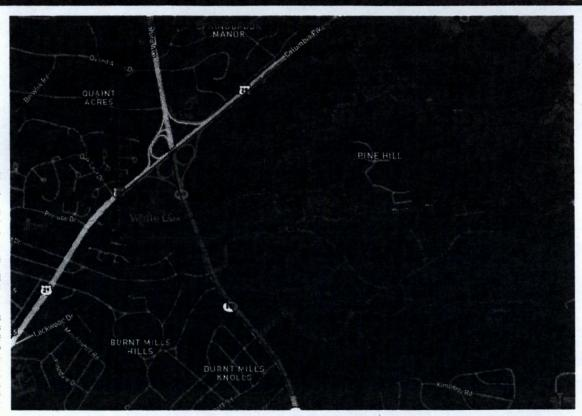
1 Bedroom Avg Rent: \$1,346

2 Bedroom Avg Rent: \$1,538





White Oak Cluster: Demographics



Note: All demographic information is presented as a representation of the HDRC's surrounding community. Demographic information and crime data are aggregated figures of each HDRC's corresponding census block groups (shown in blue above).

Cluster: White Oak Cluster

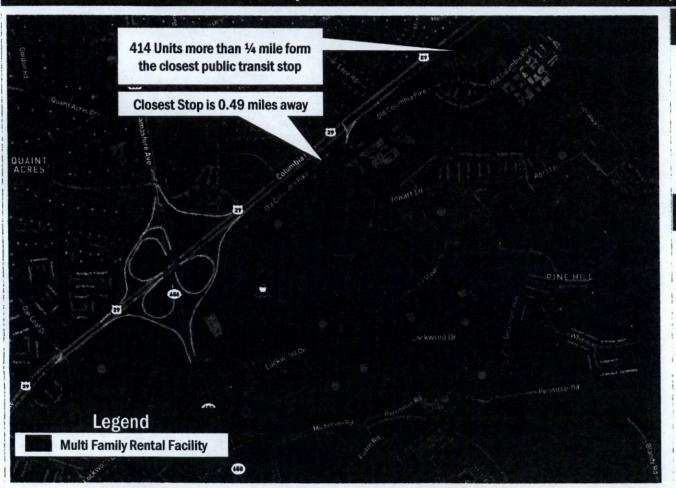
Variable	Value	Rank among 45 HDRCs
%Rental Burdened Households	55%	11
Median Income	\$57,143	40
% At or Below 100% of Poverty	16%	13
% At or Below 200% of Poverty	47%	6
% Black	61%	2
% Hispanic	26%	17
% Non-White	95%	3
%Foreign Born	42%*	
% LEP HH	7%	27
Crime per Capita 10K	603	13

^{*} Census Tract level aggregation



Public Transit Access: White Oak Cluster

Accessibility to Public Transit on SUNDAYS (lowest frequency day of the week)



Source/Note

- Note: Shown are the White Oak Cluster
 Households that are disconnected from public
 transportation on weekends(Sundays).
- Source: Maryland National Capital Parks and Planning, Montgomery County Department of Transportation, Montgomery County Department of Housing and Community Affairs, Washington Metropolitan Area Transit Authority

Legend

Single-Family Transit Accessible Residences by Trip Frequency

10

150+

- Single-Family Households **outside** 1/4 mile from Public Transit
- Active Bus Stops on Sunday
- Multi-Family Property outside of 1/4 mile of public transit access point
- Multi-Family Property Inside 1/4 mile of public transit access point

Sierra Club testimony to MoCo Council

On Veirs Mill Corridor Master Plan

February 7, 2019

Good evening! I'm Tina Slater, Transportation Chair of the MoCo group of Sierra Club, standing in for our Chair, Dave Sears, who is unable to attend this rescheduled hearing.

Overall, we are pleased and impressed with the current draft of this important plan.

Sierra Club's starting point in our review of such plans is – How will this plan help to address Climate Change? – which is the number one environmental issue facing our community and our planet.

In MoCo, one important way to address climate change is to work hard to give residents and workers more and better opportunities to get where they want and need to go without getting in the car and driving. This plan is consistent with that approach. The stated transportation goals (page 31) are commendable — "a safe, efficient and comfortable complete street that serves pedestrians, bicyclists, transit users and motorists."

We applaud the focus on improving pedestrian and bicycling infrastructure.

We urge the Council to bring BRT to Veirs Mill Road as quickly as possible. And be sure that BRT includes dedicated lanes – without dedicated lanes, the R (for Rapid) is false advertising. A truly rapid BRT is the core of this plan; without BRT, the rest of the plan falls apart.

We know that this corridor is a state highway; and thus the State Highway Administration will need to be a willing partner in several aspects of plan implementation. Please let Sierra Club know where you think we could be helpful in urging SHA to do the right things to ensure plan success.

A second important way that MoCo can address climate change is to take full advantage of transit stations as locations for mixed use, mixed income, attractive, high density neighborhoods. Here we think the plan is too timid. Don't get us wrong — we are not suggesting that the BRT stop at the corner of Veirs Mill and Randolph should have Bethesda-level densities. But we do think it's imperative that the county take full advantage of our investment in a shiny new BRT by providing many more BRT customers who can easily walk to the BRT stations. These higher density neighborhoods at each of the corridor's six BRT stations will also make great locations for affordable housing (MPDUs and other) — enabling many lower income families to have access to first rate transit.

And speaking of housing – we applaud the plan's emphasis on the preservation of existing market-rate affordable housing.

In all, this is a good plan. We think it could be made even better with a stronger push for higher density neighborhoods within walking distance of each of the six new BRT stations.

And I repeat — a truly rapid BRT is the core of this plan. Let's get the Veirs Mill BRT designed and in place as quickly as possible. And let's be sure that it's running in dedicated lanes, so that it's truly rapid.

(2)

LYNOTT, LYNOTT & PARSONS, P. A.

ATTORNEYS AT LAW 11 NORTH WASHINGTON STREET

SUITE 220

JOSEPH A. LYNOTT, III JAMES L. PARSONS, JR. JOSEPH A. LYNOTT (1928 – 2018) ROCKVILLE, MARYLAND 20850-4208

(301) 424-5100 (phone) (301) 279-0346 (fax) writer's e-mail: ilynott@LLPlawfirm.com

January 25, 2019

Hon. Nancy Navarro
Council President
100 Maryland Avenue
Rockville, Maryland 20850
countycouncil@montgomerycountymd.gov

Re: Rock Creek Woods Apartments and the Veirs Mill Corridor Master Plan

Dear Ms. Navarro and members of the council:

I am a member of Bullis Tract LLC, a family-owned entity t/a Rock Creek Woods Apartments ("RCW"), which owns a 270 unit garden apartment complex located at the intersection of Veirs Mill Road and Twinbrook Parkway. On behalf of RCW, I am writing in support of the recommendation of the Montgomery County Planning Board in its draft of the Veirs Mill Corridor Master Plan to rezone its property from R-20 (multiple family, medium density) to CRT-1.25, C-0.25, R-1.25, H-85.

The RCW property consists of two parcels totaling 12.21 acres at the northern gateway of the Veirs Mill Corridor located on the southeast and southwest corners of the intersection of Veirs Mill Road and Twinbrook Parkway (see Exhibit "A"). The property is immediately adjacent to the proposed Twinbrook Bus Rapid Transit Station recommended in the Countywide Transit Corridor's Functional Master Plan (2013). The southern portion of the property lies within three quarters of a mile of the Twinbrook Metro Station. The property is adjacent to Rock Creek Park to its east and the City of Rockville, with its concentration of neighborhood-serving retail uses, to the north.

The project consists of nine garden apartment buildings constructed in mid-1960s with a total of 270 units. The property is encumbered by two tributaries of Rock Creek and the eastern portion of the property has a sharply rolling terrain with occasional abrupt grade changes (see Existing Site Plan – Exhibit B). The apartment buildings and associated mechanical systems are nearing the end of their useful life, and the apartment units are approaching the point of functional obsolescence. The supporting utility infrastructure of the project, most notably its aging water and

LYNOTT, LYNOTT & PARSONS, P. A.

Hon. Nancy Navarro January 25, 2019 Page 2

sewer lines, are a frequent source of service interruptions. Despite substantial capital expenditures for repairs in recent years, the project's water and sewer lines are in need of replacement.

Although the property has been well maintained, the project is lacking modern market necessities and amenities. Among other matters, the project lacks ADA accessibility, modern fire code protection, energy efficient construction, building security and storm water management and forest conservation protections. Because of the age and design of this 1960s era project, the buildings and their apartment units cannot be physically retrofitted to modern standards, nor can the project be economically redeveloped or revitalized at its current development density.

In addition, because the project was constructed many years prior to the MPDU law, none of the 270 units are MPDUs.

The recommendations of the Planning Board recognize that the RCW project cannot be economically redeveloped as a multi-family project if the land is limited to its existing density, and in the absence of redevelopment, the project will gradually decline into obsolescence and disrepair depriving its residents of ADA accessibility, MPDUs, fire code and security protections and other modern amenities.

In recognition of the project's physical constraints and its close proximity to public transportation, the Planning Board has recommended rezoning the RCW property from R-20 to CRT-1.25, C-0.25, R-1.25, H-85 "to permit strategic redevelopment of higher density residential uses near the future potential BRT Stations" (P.B. draft, p.99). As also recognized by the Planning Board, redevelopment of the project can better protect the natural resources and green space of this uniquely situated property while at the same time facilitating a significant increase in affordable housing.


For the foregoing reasons, RCW respectfully requests that the County Council adopt the recommendation of the Planning Board and rezone its property to CRT-1.25, C-0.25, R-1.25, H-85.

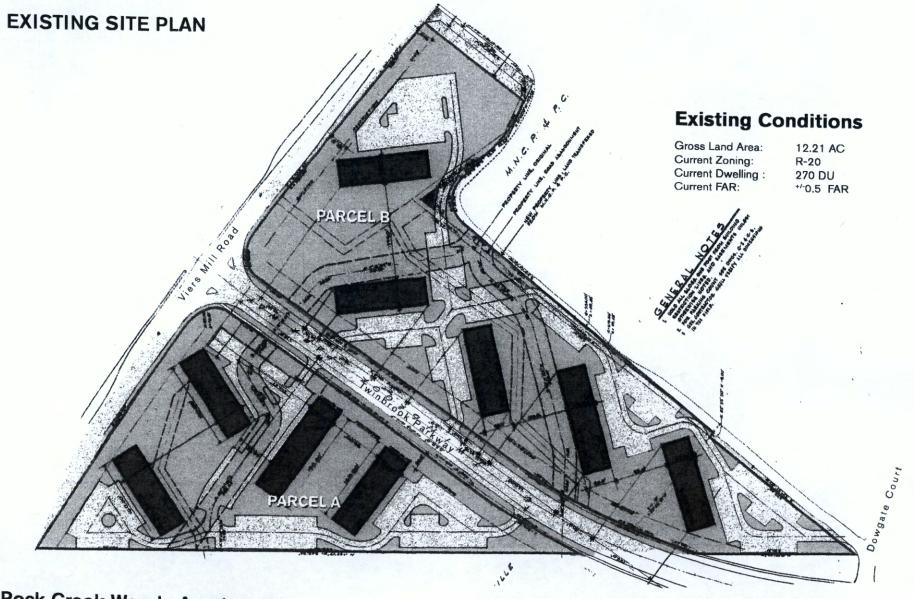
Thank you for your consideration of this request.

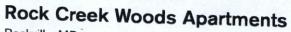
Joseph A. Lynott, III

JAL,III/dk

(24)







Rockville, MD

BULLIS TRACT LLC. | hord | coplan | macht



February 4, 2019

C. Robert Dalrymple
301.961.5208
bdalrymple@linowes-law.com
Matthew Gordon
301.961.5233
mgordon@linowes-law.com

By Email Delivery

Council President Nancy Navarro and Members of the County Council Montgomery County Council 100 Maryland Avenue Rockville, Maryland 20850

Re: Halpine Park LLC's Written Testimony for the Montgomery County Council's Public Hearing Record on the Veirs Mill Corridor Master Plan (the "Master Plan")

Dear President Navarro and Members of the County Council:

On behalf of Halpine Park LLC ("Halpine"), owner of the Halpine View apartments located at 12813 Twinbrook Parkway, 13001 Twinbrook Parkway, and 5508 Dowgate Court in Rockville ("Halpine View" or the "Property" – shown on the attached tax map), we are submitting this letter as our written testimony for the Montgomery County Council's (the "Council") February 7th public hearing on the Master Plan (specifically, the Planning Board Draft dated December 2018 – the "Public Hearing Draft"). Halpine worked closely with M-NCPPC Staff and the Planning Board on the Public Hearing Draft and is in general agreement with it as it pertains to the Property, but there remains one issue that should be addressed and resolved through the Master Plan, that being the return of a small parcel of land conveyed in 1964 at no cost from the Property by the Property owners to Montgomery County for the construction of Aspen Hill Road Extended, but which parcel is no longer needed for this purpose and thus should be recommended in the Master Plan for redevelopment by Halpine as part of the redevelopment of the remainder of Halpine View (as described herein).

The Property is located in the northeast quadrant of the intersection of Twinbrook Parkway and Halpine Road, and confronts the City of Rockville's municipal limits to the west of Twinbrook Parkway. The Twinbrook Metrorail station is approximately ½ mile from the Property, and the proposed Bus Rapid Transit ("BRT") station at the intersection of Twinbrook Parkway and Veirs Mill Road is located within ¼ mile of the Property. The Property consists of approximately 37.31 acres and was developed with 564 garden-style apartments and ancillary surface parking in the mid-1960's. The Property is currently zoned R-30 (Residential Multi-Unit Low Density – 30) pursuant to the Countywide District Map Amendment that took effect on October 30, 2014, stemming from the County's comprehensive re-write of the Montgomery County Zoning





Ordinance (Chapter 59 of the Montgomery County Code). The District Map Amendment confirmed the Property's existing R-30 zoning which was last evaluated through the Approved and Adopted 1992 North Bethesda/Garrett Park Master Plan. All of the existing 564 dwelling units at Halpine View pre-date the County's Moderately Priced Dwelling Unit ("MPDUs") regulations and thus no MPDUs or other regulated affordable dwelling units presently exist at Halpine View.

As highlighted in blue on the attached Tax Map Excerpt, the Property is divided by a narrow, vacant parcel of land owned by Montgomery County that was previously part of the Property but was acquired by the County from the owners of the Property at no cost (nominal consideration of \$10.00) in 1964 for the intended construction of Aspen Hill Road Extended (totaling approximately 1.9 acres in size, the "Aspen Hill Road Extended Parcel"). As is confirmed in the Public Hearing Draft, the Aspen Hill Extended Parcel is no longer needed or feasible for construction of a public street. As explained more fully below, the process of trying to have this parcel returned to the Property from which it came at no cost has proven to be more difficult than we believe it needs to be, and Halpine is looking at this Master Plan as an appropriate opportunity to facilitate the return to private ownership and the redevelopment of the parcel, with the rest of the Property as the highest and best use, generating tax revenue for the public benefit from a parcel otherwise generating none. As discussed more below, this would also provide additional affordable housing (MPDUs), providing even greater return to the public over existing circumstances.

Halpine View has been successful as a rental community for many years; however, the age and condition of these dwelling units do not support continued long range investment by Halpine. The cost of continued maintenance of these aging units is substantial given that many of these units do not have amenities that are comparable to many of the more recently developed multifamily housing properties in the near vicinity, with such amenities being necessary and critical to competitively respond to market demands. In addition to the existing condition of the garden style apartments that comprise Halpine View, there is currently no meaningful pedestrian or bicycle connectivity either internal to the community or linking the community to the surrounding neighborhoods, parks, or transit. Furthermore, the existing improvements do not respect the important natural environmental features on the Property (the existing improvements at Halpine View pre-date many of the environmental regulations now in effect, e.g., stormwater management, forest conservation, floodplain, etc.), which a planned and phased redevelopment of the Property would incorporate and feature as an amenity. Given these circumstances, Halpine is seeking zoning and land use recommendations for the Property that will allow for a long-term redevelopment strategy for the Property to include new dwelling units (including market-rate, MPDUs and market-rate affordable units) to replace existing improvements in a phased manner that will ultimately result in a project with the amenities and modern features that can compete



for market share into the future. The Public Hearing Draft is consistent with this desire of Halpine.

Halpine thus fully supports the Public Hearing Draft's recommendation to rezone Halpine View from the R-30 zone to CRT-1.25, C-0.25, R-1.25, H-85, to include the following residential components: (a) a minimum of 15 percent MPDUs as the highest priority public benefit; (b) 5 percent market-rate affordable units in the form of existing or new units (or some combination thereof) pursuant to a rental agreement with the Department of Housing and Community Affairs for 20 years; and (c) a range of unit sizes, including those that accommodate larger families in the form of 17.5% of all new units comprising two- and three-bedroom dwelling units. See Public Hearing Draft, p. 100. In summary, the Public Hearing Draft's land use and zoning recommendations will facilitate a transit-oriented redevelopment that would also result in the delivery of regulated affordable housing (where none presently exists), enhanced pedestrian and vehicular connectivity, a centralized public open space, and conformance with environmental regulations that presently are not addressed (as the existing improvements pre-date many of the regulations now in effect). Halpine also supports the "design guidelines" recommended for redevelopment of the Property as reflected on page 100 of the Public Hearing Draft.

While Halpine supports the Public Hearing Draft as it relates to the Property, Halpine is requesting that the County Council specifically include in the Master Plan the appropriate disposition and redevelopment of the vacant Aspen Hill Road Extended Parcel (again acquired by the County from the Halpine owners at no cost in 1964). Even more specifically, the Master Plan should identify that the Aspen Hill Road Extended Parcel be returned to Halpine so that it can be integrated into a comprehensive redevelopment of the Property with additional MPDUs and all of the other public benefits and enhancements described above and provided for in the Public Hearing Draft. As it became obvious over the years that Aspen Hill Road would never be extended through Rock Creek Park (and the Parklawn Cemetery), and thus that Aspen Hill Road Extended Parcel would not be utilized for the purpose for which it was originally acquired (at no cost), Halpine has attempted to no avail to reacquire this 1.9 acre Aspen Hill Road Extended Parcel from Montgomery County through extensive process over the last several years, including through a formal abandonment petition which resulted in a Planning Board Resolution approving the return of the "paper" street right-of-way to the Property\(^1\). As the Aspen Hill Road Extended

¹ The Planning Board approved Preliminary Plan No. 11964054A on December 19, 2013, which allows for the abandonment of the unbuilt Aspen Hill Road Extended right-of-way that currently divides the Property such that this abandoned area of approximately 1.9 acres could be incorporated into the Property for redevelopment. In addition to this abandonment process, Halpine has previously requested that the Property be included in planning boundaries of the Twinbrook Sector Plan, White Flint II Master Plan Amendment, a Minor Master Plan Amendment for the Property, and the planned Aspen Hill Master Plan Amendment. In addition to these comprehensive planning and zoning processes, Halpine filed Pre-



Parcel was conveyed by a deed in fee simple (at no cost) rather than through the more typical record platting process in 1964 (for reasons unknown), the County has taken the position that the abandonment process was of no consequence (though the County participated in that process) and that instead as a fee simple parcel the Aspen Hill Road Extended Parcel can only be disposed of through the County's disposition process set forth in Article X of Chapter 11B of the County Code. Furthermore, the County and Halpine have not been able to agree on a fair value for the return of the Aspen Hill Road Extended Parcel to Halpine (even though it was conveyed to the County by Halpine at no cost), and the County (through the Department of General Services) has essentially suspended all discussion relating to the disposition of the right-of-way parcel until after the Master Plan process is completed (also for reasons not clear to Halpine).

Halpine believes that this disposition process and the best result thereof can and should be provided for through the Master Plan. Halpine proposes that the Master Plan recommend that the Aspen Hill Road Extended Parcel be returned to Halpine and be redeveloped with the original Property, with consideration for this return being a requirement that Halpine provide 30% of the dwelling units attributable to the density of this 1.9 acre site being MPDUs. By identifying this disposition as part of the Master Plan, this unbuilt Aspen Hill Road Extension Parcel will be developed appropriately and in accord with the Public Hearing Draft along with the remainder of the Property, allowing the coordinated redevelopment of the ±37 acre Halpine View site, adding more affordable housing and the delivery of the important public benefits identified above (e.g., MPDUs, 5% market-rate affordable units regulated through an agreement with DHCA, 17.5% new and updated 2- and 3-bedroom units, public open space, pedestrian and vehicular connectivity improvements, and compliance with modern environmental regulations).

Therefore, we respectfully request that the County Council revise Page 100 of the Public Hearing Draft to specifically recommend that the unbuilt Aspen Hill Road Extension Parcel be returned to the Property from which it came (at no cost) in exchange for Halpine's commitment to provide 30% MPDUs as part of its inclusion of this 1.9 acre site, bringing the revenue and public benefits from this currently non-productive parcel of land that will never be used for its originally intended use as a public street.

We thank you for consideration of these comments, and we look forward to continuing to work with you, the Council staff and other stakeholders on the Master Plan. We will be present at the February 7th public hearing to supplement these comments with oral testimony. If you have any questions or require any additional information, please do not he sitate to contact us.

Preliminary Plan No. 720110090 in 2011, which sought the Planning Board's advice and feedback on a potential rezoning application from the R-30 Zone to the PD-60 (Urban High Density Category) Zone. Halpine has exhausted significant resources in these failed efforts to have the Property reviewed as part of either a comprehensive planning and zoning exercise or a piecemeal zoning approval.





Very truly yours,

LINOWES AND BLOCHER LLP

C. Robert Dalrymple

Matthew Gordon

cc: Members, Montgomery County Council

Ms. Marlene Michaelson, Executive Director of the County Council

Ms. Pamela Dunn, Senior Legislative Analyst

Mr. Timothy Goetzinger, Acting Director of DHCA

Mr. Ronnie Warner, Depart. of General Services

Mr. Casey Anderson, Chair, Montgomery County Planning Board

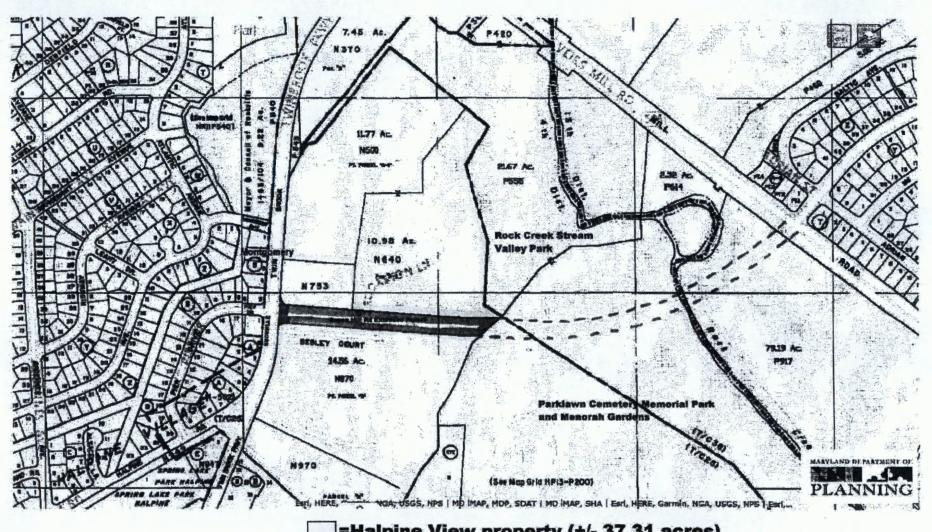
Ms. Jessica McVary, M-NCPPC

Ms. Carrie Sanders, M-NCPPC

Mr. Brian Alford, Grady Management

Mr. George Covucci, Halpine Park LLC

**L&B 7287327v4/00607.0326



=Halpine View property (+/- 37.31 acres)

=Aspen Hill Road Extended Parcel (+/- 1.9 acres)





12200 Tech Road, Suite 250, Silver Spring, MD 20904 • Phone: 301-622-2400 • Fax: 301-622-2800

TESTIMONY ON THE VEIRS MILL CORRIDOR MASTER PLAN BY STEPHANIE ROODMAN OF MONTGOMERY HOUSING PARTNERSHIP, INC. FEBRUARY 7, 2019

February 7, 2019

Good evening, Council President Navarro and members of the Council. My name is Stephanie Roodman, and I am testifying on behalf of Montgomery Housing Partnership, the largest non-profit housing developer in Montgomery County.

MHP is the developer of Halpine Hamlet Apartments, a community of 67 mainly affordable one and twobedroom apartments, located just off of Twinbrook Parkway. We support the Planning Board's recommendations to rezone our property from R-30 to CRT 1.25, with a maximum height of 85 feet. While we have no near-term plans to redevelop the property, several other market-affordable housing communities north of ours in the Twinbrook District may wish to demolish and redevelop sooner rather than later. A recent study released by the Planning Department provides new insights into what could happen if these properties are redeveloped. While redevelopment of existing multifamily buildings has been rare in the last 25 years, demolition and redevelopment by market rate developers does tend to result in a loss of affordable units. When affordable housing developers such as MHP or HOC are involved and when the County has found county owned land, additional affordable units have been developed to offset what would otherwise be a reduction in affordable housing from redevelopment. By upzoning the garden style apartments for redevelopment, the affordability of rental housing in the Twinbrook corridor will be lost if there is not a concerted effort to preserve or replace them. To the extent that the sector plan is incentivizing redevelopment along this corridor, the plan should ensure a one for one replacement of the potential loss of market rate affordable housing - this can best be done by the county aggressively seeking to identify county-owned sites where affordable housing can be located in this plan.

For example, the plan contemplates the redevelopment of the Department of Recreation's administrative offices near the intersection of Veirs Mill Road and Randolph Road once the department relocates to the county office building that is currently under construction in downtown Wheaton. However, under the design guidance section, the plan recommends the site for "attached single-family building types or stacked townhouses to transition to adjacent single-family neighborhoods." Any redevelopment of the property should be compatible with the existing neighborhood, but we would put forward that midrise multifamily construction is also appropriate for the site and can be configured such that it is in keeping with the surrounding neighborhood. We therefore request that the design guidance be amended to give equal consideration to multifamily housing. Also, language should be included to encourage affordable housing on the site. As many of you know, only 1500 units of new housing came online in 2018 in the county, which is woefully short of our county's needs. We must maximize the use of county-owned land for housing if we hope to increase housing production in Montgomery County.

Another barrier to building affordable housing at this site is the planned extension of Gannon Road to Randolph Road. The plan anticipates that the extension of this road would be the responsibility of the private developer. This would add significant costs to any redevelopment of the site and pose a serious challenge in particular to building affordable housing at the site. We request that the Council assess the

utility of this road extension and the unintended consequences that it may create for redevelopment of the property.

Another county-owned property which the Council should target for affordable housing is the Holiday Park Senior Center. The plan recommends that the zoning remain at R-60, or detached single family housing. We believe the surface parking lots surrounding the senior center are a prime opportunity for housing, especially senior housing given its immediate adjacency to a senior center. Notwithstanding the fact that solar canopies were constructed on the parking lot two years ago, the county could accomplish both its housing and sustainability goals by utilizing the surface parking lots for housing with solar on the rooftop. And again, language should be included to identify this site for affordable housing.

Lastly, we would ask that the Council take a close look at the zoning recommendations for houses of worship along Veirs Mill Road. Many churches, both locally and nationally, are experiencing declining congregations, and they may not have as much need for the amount of land that is currently dedicated towards parking or other uses. In light of these realities, we should provide religious institutions with zoning that allows them to remain in place, but which also encourages them to serve out their mission by providing affordable housing to members of our community.

Thank you for the opportunity to share our thoughts on the plan.

